


**1** SITE PLAN WITH AERIAL



		CONTRACTORS MUST VERIFY ALL DIMENSIONS ON SITE BEFORE COMMENCING ANY WORK OR PREPARING SHOP DRAWINGS All Architectural drawing sheets to be cross-referenced with other relevant disciplines.			
		Rev	Descripti	on	Date
		I			
	SUN ELEVA SUN AZIMU LANDSCAPI EACH VIEW NOMINATEI	TION FOR 3.00F TH FOR 3.00PM ING IS INDICATI POINT IS CAPT O AHD RL. THE	TRUE TO SURVE PM 22ND JUNE 20 22ND JUNE 2025 VE ONLY URED AT 1.6m AE VIEWPOINTS ARE NOT SHADOW D	25 = 18.75° = 318.94° BOVE THE	
		5 PA	WEBB AUSTR VEB3 I3: NN HAIG RTNERS	ALIA GROUP (NSW LEVEL 217 DOICHTSH NEVCASIE NOW 3300 T-61 2 4979 5225   M MCCHARCAL EIGNEHT Coffs Harbour NS MSR 70 - P0 31 NS MSR 70 - P0	EET AUSTRALIA +61 478 412 035 5RING 310 1352 689 HILLS, NSW, 2010
				office@glennhaig.co M 1 Davis Piace Glenhaven NSW 2156 DNS Phone: (02) 8850 6802 Mobile: 0419 294 533 Email : nat@specengsu	
				S Cheringhop Street S Cheringhop Street Geelong, Victoda, Aug PH: 03 5249 4800 e: admin@pmdesign.c	tralia 3320
			PORTS = LEISURE = 0	a: PO Box 82.	om.au 7 ra NSW 2540
		PROJECT NAME: MULTIPURPOSE + EVACUATIO CENTRE			
			DRESS: D PARK, TUMUT N on 81 DP 759004 1059193.		
		AERIA	L SITE PLA POINTS		INT SIZE
		SHEET ISSUE DATE: REVISION DATE: SCALE:	06/18/25 As indicated@ A1	drawing no.	REV.
000 @ A3		JOB NO.	: W366		
25	50	VERIFY DIMENSI	CILITY DESIGN GROUP PT DRAWINGS, WORK TO FI ONS ON SITE PRIOR TO C	HECKED BY: S. JOH Y. LIMITED. ALL RIGHTS RES GURED DIMENSIONS ONLI OMMENCING WORK. VISSON - NSW REG NO. 714	ERVED. DO Y.
		20/06/2025 12			





#### **VIEWPOINT 1 - 1 CLUNIE AVENUE**












### **VIEWPOINT 2 - 4 ROBERTSON STREET**











### **VIEWPOINT 3 - 2 ROBERTSON STREET**











### **VIEWPOINT 4 - 29 RICHMOND STREET**











### **VIEWPOINT 5 - 31 RICHMOND STREET**











#### **VIEWPOINT 6 - 33 RICHMOND STREET**












#### **VIEWPOINT 7 - 35 RICHMOND STREET**












#### **VIEWPOINT 8 - 37 RICHMOND STREET**







### **VIEWPOINT 9 OBLIQUE - 39 RICHMOND STREET**





### **Tumut Evac & Multipurpose Facility**











#### **VIEWPOINT 10 - CNR RICHMOND & RUSSELL STREETS**











#### **VIEWPOINT 11 - CNR RUSSELL & ROBERTSON STREETS**





